### General Property Information

3 Iti Lane, Nelson

Created: 26 October 2024

### PLEASE NOTE THIS IS NOT A LAND INFORMATION MEMORANDUM (LIM)

If you require further information on this property you can request the following:

- 1. A copy of the property file. There is a charge for this if you are not the owner of the property. The file will be either electronic or hard copy depending on the address.
- 2. Land Information Memorandum (LIM). There is a charge for this. The report contains information that is held by the council regarding the land.

Any property file whether electronic or paper will not contain:

- confidential records
- building consents that have no Code Compliance Certificate
- resource consents that are still being monitored
- subdivision resource consents
- · Land Information Memorandums (LIMs)
- Slip information



### Contents

- 1. Nelson Resource Management Plan (NRMP) Hazard Overlay Map
- 2. Hazard Study Information
- 3. Hazardous Activities and Industries List (HAIL) site information brochure
- 4. Information about Property Files
- 5. General Property Information (GPI) Summary
- 6. Property Conditions

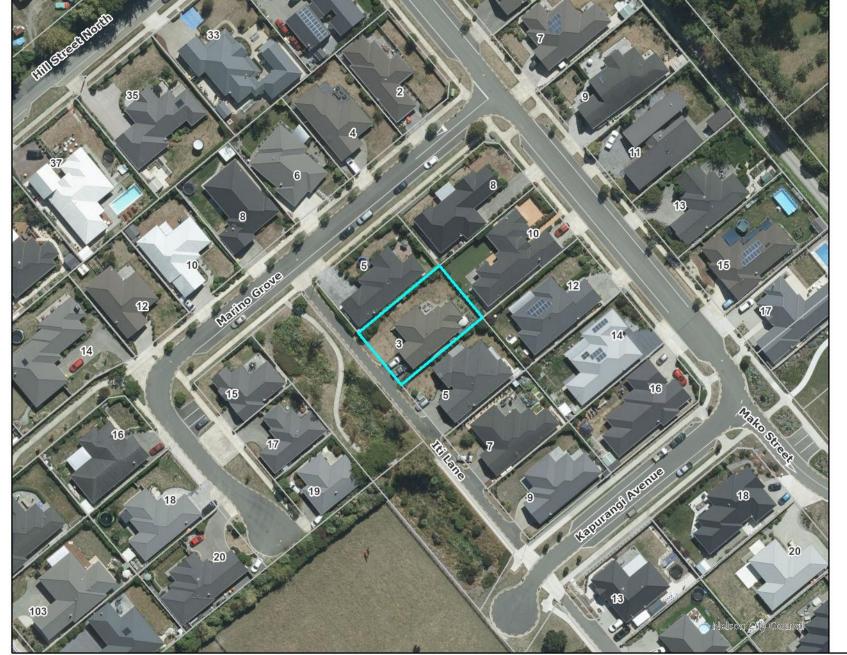



### **NRMP Hazard Overlay**

3 Iti Lane, Nelson



Legend





Created 26 October 2024



### **Hazard Study Information**

It is part of Council's role to research and collect new information on a variety of local hazards so we can help to appropriately manage the risk to people and property. Council is required by law not only to investigate hazards, but to make the research available to anyone who is affected or interested.

The information below only relates to the areas covered by Council's recent research. It is important to note that there is potential for flooding, liquefaction, landslides and other natural hazards to happen in other areas around Nelson too.

Refer to the links for maps and information on the hazards below.

#### **Fault Hazard**

http://www.nelson.govt.nz/environment/nelson-plan/natural-hazards/faults-line/

### **Nelson Flood Models**

http://www.nelson.govt.nz/environment/nelson-plan/natural-hazards/flooding/

Interactive map <a href="http://nelson.govt.nz/river-flooding-map">http://nelson.govt.nz/river-flooding-map</a>

### Liquefaction

http://www.nelson.govt.nz/environment/nelson-plan/natural-hazards/liquefaction/

### Historic land use and potential soil contamination

http://www.nelson.govt.nz/building-and-property/hail-sites

#### **Coastal Inundation**

https://shape.nelson.govt.nz/coastal-hazards

### **Slope Instability Overlay**

http://www.nelson.govt.nz/environment/nelson-plan/natural-hazards/slope-instability/

### More information

Copies of all the latest reports and information that Council holds on hazards are available to download on our website at <a href="http://nelson.govt.nz/environment/nelson-plan/natural-hazards/">http://nelson.govt.nz/environment/nelson-plan/natural-hazards/</a>

## How can I find out if my soil is contaminated or not?

Inclusion on the HAIL site database does not mean that the soil must be tested. However, if you have reason to believe your soil is definitely contaminated or you want to know for your own information, you could get it tested.

Where the NESCS requires that a preliminary or detailed site investigation is done as part of a proposed change to land use or earthworks at a potentially contaminated site, that must be done by a "Suitably Qualified and Experienced Person" (SQEP).

This means that soil sampling done by anyone other than a SQEP can't be accepted as evidence of the contamination status of the site.


A SQEP has to be well qualified and have lots of experience assessing potentially contaminated land. Nelson City Council and Tasman District Council hold a joint list of SQEP's who can provide a contamination assessment. See a copy of the current list on the website.

### More information

For more details about the HAIL, the Council database, soil testing, possible contaminants and the NESCS, please visit the Council website, nelson.govt.nz and search on HAIL.



# H.A.I.L SITES



Nelson City Council
te kaunihera o whakatū

Civic House, 110 Trafalgar Street, Nelson 03 546 0200 • nelson.govt.nz





### What are HAIL sites?

HAIL sites are pieces of land where hazardous substances might have been used, stored or disposed of. These are identified by the Hazardous Activities and Industries List (HAIL), which is a group of activities and industries that are considered likely to cause land contamination. The list has been compiled by the Ministry for the Environment. The HAIL aims to identify most situations where hazardous substances could cause, and in many cases have caused, land contamination.

The fact that an activity or industry appears on the list does not mean that hazardous substances were used or stored on all sites occupied by that activity or industry. Nor does it mean that a site used by that industry will always have hazardous substances present in the land. The list just highlights that there is a greater probability of site contamination occurring than for other uses or activities.

You can download a copy of the HAIL on the Council website, nelson.govt.nz and search on HAIL.

# Why is Council identifying HAIL sites?

By identifying sites where hazardous substances might have been used, stored or disposed of, we can ensure that the sites do not present a risk to human health when they are used or developed.

It helps Council and the community to comply with the National Environmental Standard for Assessing and Managing Contaminants in Soil to Protect Human Health (NESCS).

It informs land owners that there is potential for the land to be contaminated and that further investigation would be needed before constructing new buildings or changing the land use. A resource consent may be needed in some cases.

# Is a HAIL site the same as a contaminated site?

No. It's important to note that this is a land use assessment and no soil testing has been carried out by Council. Inclusion on the database does not mean that soil contamination is present.

Nelson City Council has made a database of all the areas of Nelson where our information shows that HAIL activities are taking or have taken place. Research has been done using historical photos, trade directories and property information to establish which areas of land in Nelson could be at risk of contamination because they are likely to have been used for HAIL activities in the past. For example, if the land was once an orchard and chemical sprays were used, or perhaps it was a farm that had a sheep dip or a fuel tank, there is a risk of soil contamination.

# My property is listed as a HAIL site – what does that mean for me?

Inclusion on the HAIL site database does not necessarily mean that your soil is contaminated. Using a raised garden bed for growing vegetables can be helpful if you are concerned about soil contamination.

Also, if you want to build on your property, you will need to meet the requirements under the National Environmental Standard for Assessing and Managing Contaminants in Soil to Protect Human Health (NESCS). This could mean you may need a resource consent to carry out certain work.

If you are especially concerned or have reason to believe that your soil is definitely contaminated you can get it tested at your own expense. For more information about soil testing see our website, nelson.govt.nz and search on HAIL.

### Can a property be removed from the database?

The only way to remove a property from the database is to show that HAIL activity has never taken place on that site.

However, if you have any soil testing or other relevant information, please let Council know as this can be included in the property file and used to update the status of the property on the database.

# I am considering selling, buying a property or building on a HAIL site. What does that mean?

Information about whether a property is on the HAIL site database will be included on a Land Information Memorandum (LIM) for the property you are considering. A LIM is advisable when purchasing a property to ensure you are aware of the most accurate information we have relating to that property.

Information relating to HAIL status is also included on the Project Information Memorandum (PIM) for the property which you should request before doing any building project.

Be aware that if a property is included on the HAIL site database, and you wish to carry out any Building works, you will have to comply with the NESCS regulations (Sections 7 to 11). A resource consent may be required if the project cannot comply with the "permitted standards" in these regulations. The NESCS regulations are also triggered when a subdivision consent is applied for.

The requirements will vary from case to case, so it's important to talk to the Council early in the process for any activity that you're planning to carry out, including building, earthworks, subdivision etc.





### Information about property files

Nelson City Council has made this information available under Sections 10 to 18 (inclusive) of the Local Government Official Information and Meetings Act 1987 only. Nelson City Council does not warrant its accuracy and disclaims all liability whatsoever for any error, inaccuracy or incompleteness of the information without seeking appropriate independent and professional advice. The information provided does not constitute a Land Information Memorandum or any similar document. All Property Records are the property of Nelson City Council.

Property information held on a property file is for completed applications only. Applications being processed are added to the property file once the process is completed or code compliance certificate issued.

Any property file whether electronic or paper may exclude:

- confidential records
- building consents that have no Code Compliance Certificate
- resource consents that are still being monitored
- subdivision resource consents
- Land Information Memorandums (LIMs)
- Slip information

Information regarding slip reports on a property can be obtained by purchasing a LIM.

Older plans may include microfiche records and be of poorer quality.

### General Property Information: 1962076030

### **Property**

Valuation No	1962076030
Location	3 Iti Lane, Nelson
Legal Description	LOT 26 DP 443566
Area (Hectares)	0.0564

### Rates

### **Government Valuation**

Land	475,000
Improvements	445,000
Capital Value	920,000

Current Rates Year 2024 to 2025

### Planning/Resource Management

5/11/15	RESOURCE CONSENT 085003V2: Variation to conditions of RM085003V1 to
	provide for changes to staging in the Waimeha Subdivision : Section 224 Issued
	29/06/16
	(Farry days related to the 1000070000)

(Found on related property: 1962076000)

22/02/13 RESOURCE CONSENT 085003V1 : Waimeha: Variation to RM085003 to provide for connecting road links between approved Stage 2 and proposed Stage 3 (subject to RM125264) in the Waimeha Subdivision : Sec 133A Minor Amendment 12/02/13

(Found on related property: X1962076001)

18/07/11 RESOURCE CONSENT 115110 : Operation of 12 showhomes : Decision Notified 27/06/11 (Found on related property: 1962076001)

(Found on related property: 1962076001)

27/05/08 RESOURCE CONSENT 085003 : 82 lot residential subdivision with associated works also to operate 10 showhomes with less than required parking. Waimeha Subdivision Stages 1 & 2 : Section 224 Issued 17/10/11 (Found on related property: 1962076001)

14/06/05 RESOURCE CONSENT 055121 : 2 rural Lots. Lot 1 to be amalgamated with Lot 1 DP 335875. : Section 224 Issued 5/07/05 (Found on related property: 1962076000)

### **Building**

16/05/13	BUILDING CONSENT 130104 : Domestic Dwelling : Code Compliance Certificate
	issued 24/09/13

11/08/06 BUILDING CONSENT 060532 : Alter & Extend Dwelling, Alter Basement Garage, and Erect Decks : NO CCC WILL BE ISSUED : Decision made under S93 BA2004

12/10/20

(Found on related property: 1962076000)

16/02/93 BUILDING CONSENT 25089: ALTER, EXTEND DOMEST. WORK: Code Compliance

Certificate issued 19/11/99

(Found on related property: 1962076000)

Licences

No information located

Sewer and Drainage

No information located

Land and Building Classifications

No information located

**Transport** 

No information located

**Special Land Features** 

No information located

**Swimming Pools** 

No information located

Other

21/04/17 LIM APPLICATION L170232L170232: LAND INFORMATION MEMORANDUM

3/11/04 LIM APPLICATION L040276L040276 : LAND INFORMATION MEMORANDUM (Found on related property: 1962076000)

OTHER Correspondence - 3 Iti Lane - Building Plan in accordance with the Restrictive Covenants - Wahanga Ltd - 03MAY2017

Copyright © 2024 MAGIQ Software Limited. All rights reserved.



### **Conditions Report**

Search



View All Conditions (https://nelsoncity.sharepoint.com/sites/ecm-propertyhub/SitePages/NMapConditions.aspx? q=Filename:"Property Condition C1402" OR Filename:"Property Condition C1546" OR Filename:"Property Condition C1552" OR Filename:"Property Condition C1717")

LINZ ID	Address	Condition Number	Condition Description	Diagram	Links
7343710	3 Iti Lane Nelson	C1402	Air Plan	N	Open in SharePoint (https://nelsoncity.sharepoint.com/sites/ecm-propertyhub/SitePages/NMapConditions.aspx? q=Filename:"Property Condition C1402")
7343710	3 Iti Lane Nelson	C1546	Consent Notice	N	Open in SharePoint (https://nelsoncity.sharepoint.com/sites/ecm-propertyhub/SitePages/NMapConditions.aspx? q=Filename:"Property Condition C1546")
7343710	3 Iti Lane Nelson	C1552	Foundations/Topsoil	Y	Open in SharePoint (https://nelsoncity.sharepoint.com/sites/ecm- propertyhub/SitePages/NMapConditions.aspx? q=Filename:"Property Condition C1552")
7343710	3 Iti Lane Nelson	C1717	Stormwater Management	N	Open in SharePoint (https://nelsoncity.sharepoint.com/sites/ecm- propertyhub/SitePages/NMapConditions.aspx? q=Filename:"Property Condition C1717")



Condition No	C1717			
Condition to be	Created			
Address	99 to 105 Champion Rd; 29 to 43 Hill St North; 2 to 20 Marino Grove; 3 to 17 Mako St; 3 to 5 Iti Lane			
Legal Description	Lots 1 to 43 DP443566			
Property Owner or Subdivider	Wahanga Ltd			
Diagram included	NA			
Engineering Plan No	NA			
Resource Consent No	RM085003			
Reason for Condition	As a result of subdivision			
Date condition created	12 May 2016			
Condition recommended by (Name & Role)  Any staff member	Kathy Mardon, Administrator Consents & Compliance			
Condition authorised by (Name & Role)  Team Leader or Manager	Carl Jenkins, Team Leader			
Date created in GIS	12 May 2016			
Created by Name & Role	Ian Tyler – GIS Analyst			

### Condition

- 1. All owners and prospective owners should obtain a copy of the following documents:
  - (a) "Stormwater Information Kit Waimeha Subdivision Stage 1 Lots 1 to 43" dated July 2011, prepared by Woods Ltd, and held by Nelson City Council under Document No. A797068, <a href="https://tardis/A797068">https://tardis/A797068</a>; and
  - (b) "Stormwater Management Brochure a Guide for Landowners Waimeha Subdivision, Stage 1, Lots 1 to 43", prepared by Woods Ltd, Dated July

2011; this document is available electronically from Nelson City Council, <u>HTTP://Tardis/A797037</u>

DATE: 21-Aug-12 CONDITION No: C1402

STREET ADDRESS: All properties contained in Airshed B2 (consult Fig.

A2.2B in Air Plan)

DIAGRAM: No

LEGAL DESCRIPTION Various

PROPERTY OWNER

or SUBDIVIDER: Various

SCHEME PLAN No: NA

NCC PLAN No: Air Quality Plan

AUTHORITY: Principal Adviser, City Development (see David

Jackson or Richard Frizzell)

#### **REASON FOR CONDITION:**

(Abbreviated) This property may contain a domestic spaceheater or open fire that falls under the rules set out in the Council's Air Quality Plan. Under rule AQr.24.1, within the Urban Area the use of open fires must cease on or before 1 January 2008 (except that any 'Jetmaster' type open fire (including Warmington brands) may continue until 1 January 2013). Discharge to air from open fires is prohibited after that date. In addition, within Airshed B2 (as defined in the air plan) the use of existing enclosed burners installed before 1991 was phased out by 1 Jan 2010 and burners installed between 1991-95 by 1 Jan 2012. This is necessary to meet the targets imposed by the National Environmental Standards for air quality.

### CONDITION:

The Air Quality Plan states that within this airshed (Airshed B2 – consult Fig A2.2 in Air Plan) no discharge from domestic-type fires may occur after the cessation date below.

Type of heating appliance	<b>Cessation Date</b>	
	May no longer be used from:	
Open fires	1/01/2008	
('Jetmaster' type Open Fires)	(1/01/2013)	
Burners installed before 1991	1/01/2010	
Burners installed between 1991 and 1995	1/01/2012	

Council approved wood burners may only be installed in place of an existing 'lawfully installed' burner (rule AQr.25). (continues next page)

If you live in Airshed B2 (Stoke) and are either building a new home or do not have an existing enclosed wood burner, you can apply for a building consent to install an ultra-low emission wood burner (ULEB) (rule Aqr.26A)

NOTE: In buildings that currently do not have a solid fuel burner, a limit of 999 ULEBs applies in Airshed B2.

For further information on other approved burner options refer to the NCC website: <a href="http://www.nelson.govt.nz/environment/air-quality/approved-burners/">http://www.nelson.govt.nz/environment/air-quality/approved-burners/</a>

Note: rule AQr.25A contains special transitional provisions for houses in former Rural Areas which have become part of the Urban Area since the Air Quality Plan was notified in August 2003.

Amended: 1 October 2018

Date Entered: 21-Aug-12

Date	30 Aug	ust 2011	Condition No.	C1546	
Street address		Champion Road Hill Street North & New Streets			
Diagram		No			
Legal Description		Lots 1 to 43 DP 443566, Lot 2 DP356002			
Property Owner or		Wahanga Ltd			
Subdivider					
Scheme Plan No.					
Resource Consent No.		RM085003			
Authority		Shane Overend			
Reason for condition		Landowners must install and maintain low impact stormwater devices within their lots			

#### Condition

1. At the time of building consent the landowner shall install low impact stormwater devices to the requirements and details outlined in the documents referenced below. A consent notice has been registered on the title of these lots setting out this requirement and also that the landowner is responsible for the ongoing maintenance and works to ensure the devices are kept in good working order at all times.

#### Refer to documents:

- "Woods Stormwater Information Kit Waimeha Subdivsion, Stage 1 Lots 1 to 43, July 2011, Job Number 40036" <a href="https://tardis/1147563"><u>HTTP://tardis/1147563</u></a>
- "Woods Stormwater Management Brochure A Guide for Landowners Waimeha Subdivision Stage 1 Lots 1 to 43, July 2011, Job number 40036" <u>HTTP://Tardis/1147562</u>
- "Cardno TCB Stormwater Disposal Report, December 2007", <u>HTTP://Tardis/1150909</u> and appendices A to D of this report <u>HTTP://Tardis/1150932</u>

Date entered: 22<sup>nd</sup> September 2011

Date	21 Sept	tember 2011	Condition No.	C1552	
Street address		Champion Rd, Hill St North and New Streets			
Diagram		Yes			
Legal Description		Lots 1 to 42 DP443566			
Property Owner or		Wahanga Ltd			
Subdivider					
Scheme Plan No.					
Resource Consent No.		RM085003			
Authority		Mike Johnston			
Reason for condition		As a result of subdivision			

### Condition

- 1. All of the subdivision has been certified by Swanney Geotechnical and Civil Engineering as geotechnically suitable for building on. Where tested 'good ground', as defined in NZS3604: 1999 *Timber Framed Buildings*, is present at shallow depth (<800 mm).
- 2. As part of the subdivision, structural fill certified by Swanney Geotechnical and Civil Engineering as placed in accordance with NZS 4431: 1989 Code of Practice for Earth Fill for Residential Development, exists within the subdivision as approximately depicted on drawings Depth of Cut/Fill Asbuilt Sheets 1 to 4, dated July 2011 <a href="https://Tardis/1161124">https://Tardis/1161124</a> --+ Interfaces between fill and in situ materials exist on a number of lots and should be taken into account during development of those lots. Fill thickness is generally <400 mm but is locally up to 1.1 m in thickness.
- 3. Topsoil may be of variable thickness and, possibly as a result of past agricultural activities, patches of softer ground may be present in natural ground.
- 4. Foundations shall penetrate topsoil, subsoil and, where present, non-certified fill to found in competent natural ground or fill certified in accordance with NZS 4431: 1989 Code of Practice for Earth Fill for Residential Development.
- 5. Ground for foundations complying with NZS 3604: 1989 *Timber Framed Buildings* shall be tested in accordance with that code.
- 6. Beneath concrete ground slab foundations all topsoil shall be removed and replaced by compacted hard fill.
- 7. Foundations not meeting NZS 3604: 1989 shall be specifically investigated, designed and inspected during construction by or under the direction of a chartered professional engineer practising in civil engineering and experienced in foundation design.
- 8. All excavations and their backfilling shall be in a manner that minimises infiltration into the adjacent ground.
- 9. All fills supporting buildings, driveways and hardstanding areas shall be placed in accordance with NZS 4431: 1989 *Code of Practice for Earth Fill for Residential Development*.

- 10. Lots shall be graded and/or appropriate drainage put in place to prevent detrimental ponding and to divert water away from foundation elements. Lot development generally shall not negatively alter surface drainage of adjacent properties.
- 11. On lots 1 to 3 and 19 to 24 inclusive, stormwater from roofs, hardstanding or impermeable areas, retaining wall drainage, surface drains and new subsoil drains, and overflows from ponds or pools and any seepages encountered during development of the lots shall be collected and discharged in a controlled manner as described in "Stormwater Information Kit Waimeha Subdivision Stage 1 (Lots 1 to 43)", dated July 2011 (HTTP://Tardis/1147563).

Advisory Note: Lot 43 has no certified building site it being part of a future stage of the subdivision.

12. All stormwater from roofs, hard standing or impermeable areas, and overflows from ponds and pools shall be collected and discharged in a controlled manner to the Nelson City Council Stormwater System.

Swanney Geotechnical and Civil Engineering *Waimeha Subdivision, Hill Street North, Nelson Stage 1 Building Site and Fill Certification* (ref.1180 le01), dated 8 August 2011, <a href="http://Tardis/1161124">http://Tardis/1161124</a> relates to the general suitability of the lots. It does not remove the need for specific site investigation, design and inspection as required by the Building Code, NZS 3604: 1999 and NZS 4431: 1989.

Date entered: 23<sup>rd</sup> September 2011

