

## RECORD OF TITLE UNDER LAND TRANSFER ACT 2017 FREEHOLD





R.W. Muir Registrar-General of Land

Identifier	510440
Land Registration District	Nelson
Date Issued	12 May 2010

**Prior References** 488969

Estate	Fee Simple
Area	2278 square metres more or less
Legal Description	Lot 27 Deposited Plan 427937
<b>Registered Owners</b>	

David Charles Macdonald, Susan Elizabeth Hamilton and Matthew Vincent Churstain

EstateFee Simple - 1/7 shareArea2081 square metres more or lessLegal DescriptionLot 82 Deposited Plan 427937Registered OwnersImage: Comparison of the state of

David Charles Macdonald, Susan Elizabeth Hamilton and Matthew Vincent Churstain

## Interests

Subject to the Coal Mines Amendment Act 1950

Subject to Section 59 Land Act 1948

Appurtenant hereto is a right of way specified in Easement Certificate 148321 - 16.4.1973 at 11:41 am

Appurtenant hereto is a right of way created by Transfer 326326.2 - 15.4.1993 at 10:40 am

Subject to Section 241(2) and Sections 242(1) and (2) Resource Management Act 1991(affects DP 427937)

Subject to a right (in gross) to convey telecommunications and computer media over Lot 82 DP 427937 in favour of Telecom New Zealand Limited created by Easement Instrument 8487327.9 - 12.5.2010 at 2:41 pm

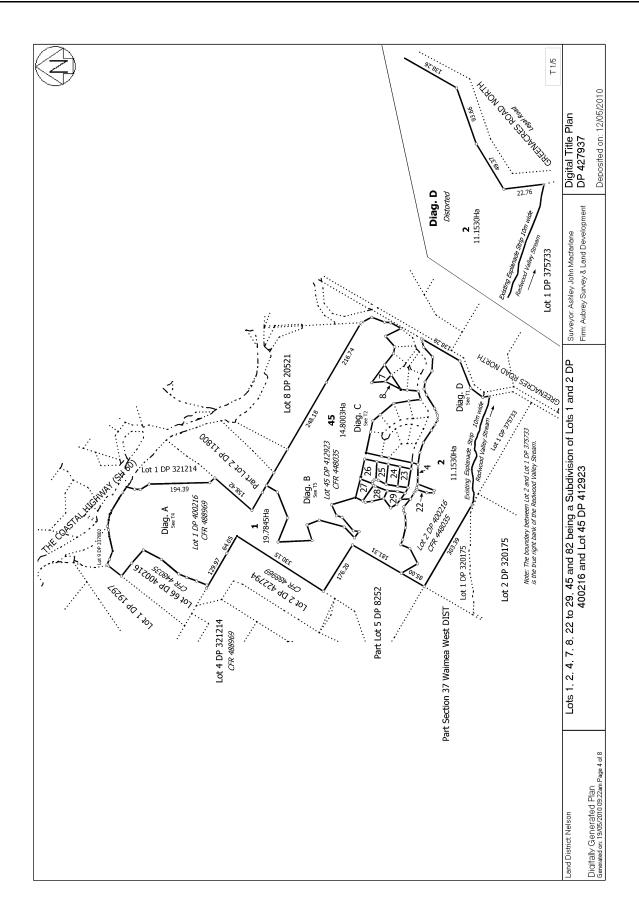
The easements created by Easement Instrument 8487327.9 are subject to Section 243 (a) Resource Management Act 1991

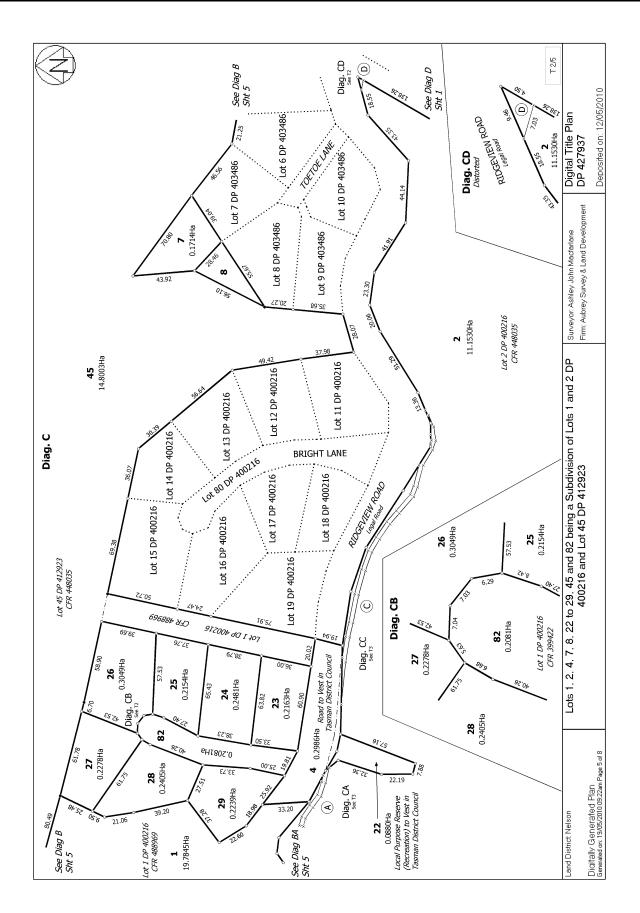
Subject to a right (in gross) to convey electricity, telecommunications and computer media over Lot 82 DP 427937 in favour of Network Tasman Limited created by Easement Instrument 8487327.10 - 12.5.2010 at 2:41 pm

The easements created by Easement Instrument 8487327.10 are subject to Section 243 (a) Resource Management Act 1991

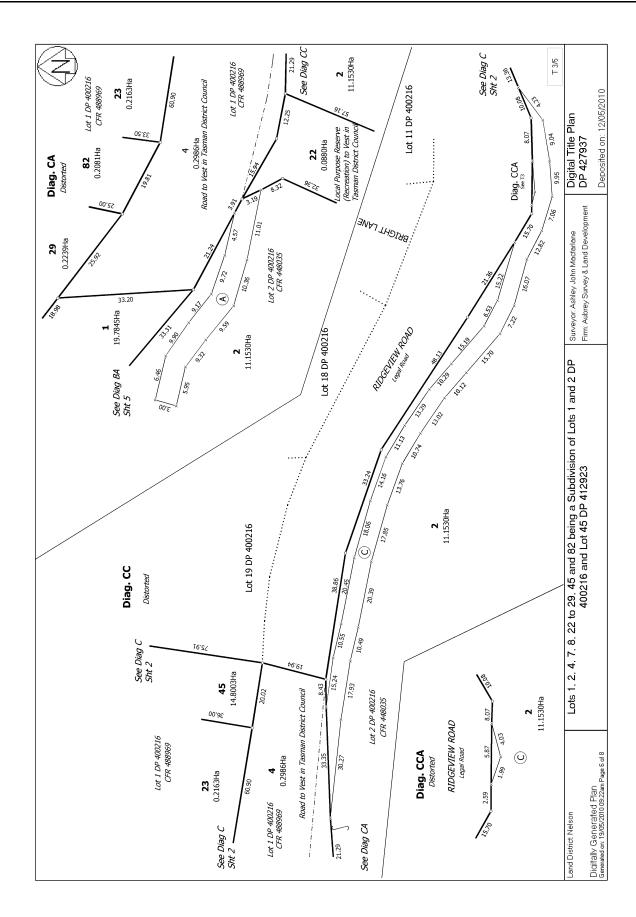
Land Covenant in Easement Instrument 8487327.11 - 12.5.2010 at 2:41 pm

8487327.12 Consent Notice pursuant to Section 221 Resource Management Act 1991 - 12.5.2010 at 2:41 pm (Affects Lot 27 DP 427937)





Identifier



510440

